#### **TASMANIA**

\_\_\_\_

### POLICE OFFENCES REGULATIONS 2024 STATUTORY RULES 2024, No. 75

#### **CONTENTS**

#### **PART 1 – PRELIMINARY**

- 1. Short title
- 2. Commencement
- 3. Interpretation

#### PART 2 – CONSUMPTION AND POSSESSION OF LIQUOR

- 4. Public places where liquor consumption is prohibited
- 5. Public places where liquor consumption periodically prohibited

#### PART 3 – CONFISCATION AND CLAMPING OF VEHICLES

- 6. Prescribed offences
- 7. Special compulsory penalty for section 37MA of Act

#### **PART 4 – MISCELLANEOUS**

- 8. Identified organisations for purposes of section 6A(3) of Act
- 9. Prescribed person for purposes of section 37JA of Act
- 10. Fee for permit under section 49 of Act
- 11. Prescribed amounts for purposes of section 49 of Act
- 12. Infringement notices

#### **SCHEDULE 1 – PUBLIC PLACES**

### SCHEDULE 2 – PLANS

### **SCHEDULE 3 – INFRINGEMENT NOTICES**

#### POLICE OFFENCES REGULATIONS 2024

I, the Lieutenant-Governor in and over the State of Tasmania and its Dependencies in the Commonwealth of Australia, acting with the advice of the Executive Council, make the following regulations under the *Police Offences Act 1935*.

Dated 18 November 2024.

A. M. BLOW Lieutenant-Governor

By His Excellency's Command,

FELIX ELLIS

Minister for Police, Fire and Emergency Management

#### PART 1 – PRELIMINARY

#### 1. Short title

These regulations may be cited as the *Police Offences Regulations 2024*.

#### 2. Commencement

These regulations take effect on 10 December 2024.

### Police Offences Regulations 2024 Statutory Rules 2024, No. 75

Part 1 – Preliminary

### r. 3

### 3. Interpretation

In these regulations –

Act means the Police Offences Act 1935;

photographic detection device has the same meaning as in the Vehicle and Traffic Act 1999;

speeding offence has the same meaning as in the Vehicle and Traffic Act 1999.

# PART 2 – CONSUMPTION AND POSSESSION OF LIQUOR

# 4. Public places where liquor consumption is prohibited

The following places are prescribed as public places for the purposes of section 25 of the Act:

- (a) the area of land specified in Part 1 of Schedule 1 and known as Franklin Square;
- (b) the area of land specified in Part 2 of Schedule 1 and known as Glenorchy Council Memorial Gardens;
- (c) the area of land specified in Part 3 of Schedule 1 and known as North Hobart Cultural Park and Skate Park:
- (d) the area of land specified in Part 4 of Schedule 1 and known as St Davids Park.

# 5. Public places where liquor consumption periodically prohibited

- (1) A public place specified in subregulation (2) is prescribed as a public place to which section 25 of the Act applies only during the periods, and at the times, specified for that public place in subregulations (3), (4) and (5).
- (2) For the purposes of subregulation (1), the public places are as follows:

- (a) the area of land specified in Part 5 of Schedule 1 and known as Hobart Regatta Grounds;
- (b) the area of land specified in Part 6 of Schedule 1 and known as Hobart Rivulet Linear Park;
- (c) the area of land specified in Part 7 of Schedule 1 and known as John Doggett Park;
- (d) the area of land specified in Part 8 of Schedule 1 and known as Parliament House Grounds;
- (e) the area of land specified in Part 9 of Schedule 1 and known as Princes Park;
- (f) the area of land specified in Part 10 of Schedule 1 and known as Salamanca Lawns;
- (g) the area of land specified in Part 11 of Schedule 1 and known as Soundy Park;
- (h) the area of land specified in Part 12 of Schedule 1 and known as Tasman Monument;
- (i) the area of land specified in Part 13 of Schedule 1 and known as University Rose Gardens.
- (3) For the purposes of the public places specified in subregulation (2)(a), (b), (c), (g) and (i), the

- period and time is every day of the year between the hours of 8 p.m. and 8 a.m. the following day.
- (4) For the purposes of the public places specified in subregulation (2)(d), (f) and (h), the periods and times are
  - (a) from 10 December in any year to 1 January the following year, inclusive, between the hours of 3 p.m. on any of those days and 10 a.m. the following day; and
  - (b) from 2 January in any year to 9 December in that year, inclusive, between the hours of 10 p.m. on any of those days and 10 a.m. the following day.
- (5) For the purposes of the public place specified in subregulation (2)(e), the period and time is every day of the year between the hours of 10 p.m. and 10 a.m. the following day.

## PART 3 – CONFISCATION AND CLAMPING OF VEHICLES

#### 6. Prescribed offences

- (1) For the purposes of Division 2 of Part IVA of the Act, the following offences are prescribed:
  - (a) an offence against section 13 of the *Vehicle and Traffic Act 1999*, if the offender has been charged on at least one previous occasion with an offence against
    - (i) that section; or
    - (ii) section 19A of the *Road Safety* (Alcohol and Drugs) Act 1970;
  - (b) a speeding offence if the prescribed speed-limit is exceeded by 45km/h or more.
- (2) In the application of Division 2 of Part IVA of the Act to a speeding offence, a police officer may find that a person has committed such an offence as result of the examination of a photograph from a photographic detection device.

### 7. Special compulsory penalty for section 37MA of Act

For the purposes of section 37MA of the Act, the prescribed amount (of the fine constituting the special compulsory penalty) is 4 penalty units.

#### **PART 4 – MISCELLANEOUS**

# 8. Identified organisations for purposes of section 6A(3) of Act

For the purposes of section 6A(3) of the Act, the following organisations are each prescribed to be an identified organisation:

- (a) the motorcycle club known as Outlaws;
- (b) the motorcycle club known as Rebels;
- (c) the motorcycle club known as Bandidos;
- (d) the motorcycle club known as Black Uhlans;
- (e) the motorcycle club known as Devil's Henchmen:
- (f) the motorcycle club known as Nomads;
- (g) the motorcycle club known as Finks.

## 9. Prescribed person for purposes of section 37JA of Act

For the purposes of section 37JA(3)(e) of the Act, prescribed persons are persons who are employed, or engaged, by a department while those persons are acting in the course of their duties under one or more of the following Acts:

- (a) Biosecurity Act 2019;
- (b) Nature Conservation Act 2002.

#### 10. Fee for permit under section 49 of Act

For the purposes of section 49(3) of the Act, the prescribed fee is 26 fee units.

## 11. Prescribed amounts for purposes of section 49 of Act

- (1) For the purposes of section 49(6)(a)(i) of the Act, the prescribed amount is \$10 000 000.
- (2) For the purposes of section 49(6)(a)(ii) of the Act, the prescribed amount is \$15 000 000.
- (3) For the purposes of section 49(6)(a)(iii) of the Act, the prescribed amount is \$15 000 000.

#### 12. Infringement notices

For the purposes of section 61 of the Act –

- (a) an offence against a provision of the Act specified in column 2 of the table in Schedule 3 is prescribed as an offence for which an infringement notice may be issued and served; and
- (b) a penalty specified in column 3 of that table is prescribed as the penalty for the offence to which it relates.

#### SCHEDULE 1 – PUBLIC PLACES

Regulations 4 and 5

#### PART 1 – FRANKLIN SQUARE

All that area of land comprising about 6 323 square metres, shown as Lot 1 and bounded by a heavy black line and shaded on Plan 7977 in the Central Plan Register, a reduced copy of which is set out, by way of illustration only, in Part 1 of Schedule 2.

## PART 2 – GLENORCHY COUNCIL MEMORIAL GARDENS

All that area of land comprising about 4 903 square metres, shown as Lot 1 and bounded by a heavy black line on Plan 8876 in the Central Plan Register, a reduced copy of which is set out, by way of illustration only, in Part 2 of Schedule 2.

## PART 3 – NORTH HOBART CULTURAL PARK AND SKATE PARK

All that area of land comprising about 7 058 square metres, shown as Lot 1 and bounded by a heavy black line and shaded on Plan 9518 in the Central Plan Register, a reduced copy of which is set out, by way of illustration only, in Part 3 of Schedule 2.

#### PART 4 – ST DAVIDS PARK

All that area of land comprising about 2.039 hectares, shown as Lot 1 and bounded by a heavy black line and shaded on Plan 7976 in the Central Plan Register, a reduced copy of which is set out, by way of illustration only, in Part 4 of Schedule 2.

#### PART 5 – HOBART REGATTA GROUNDS

All that area of land comprising –

- (a) about 7.656 hectares, shown as Lot 1; and
- (b) about 5 387 square metres, shown as Lot 2 –

and bounded by heavy black lines and shaded on Plan 9519 in the Central Plan Register, a reduced copy of which is set out, by way of illustration only, in Part 5 of Schedule 2.

#### PART 6 – HOBART RIVULET LINEAR PARK

All that area of land comprising –

(a) about 1.932 hectares, shown as Lot 1 and bounded by a heavy black line and shaded on Plan 9522 in the Central Plan Register, a reduced copy of which is set out, by way of illustration only, in Part 6 of Schedule 2; and

- (b) about 1.16 hectares, shown as Lot 2 and bounded by a heavy black line and shaded on Plan 9523 in the Central Plan Register, a reduced copy of which is set out, by way of illustration only, in Part 7 of Schedule 2; and
- (c) about 9 154 square metres, shown as Lot 3 and bounded by a heavy black line and shaded on Plan 9524 in the Central Plan Register, a reduced copy of which is set out, by way of illustration only, in Part 8 of Schedule 2.

#### PART 7 – JOHN DOGGETT PARK

All that area of land comprising about 5 830 square metres, shown as Lot 1 and bounded by a heavy black line and shaded on Plan 9544 in the Central Plan Register, a reduced copy of which is set out, by way of illustration only, in Part 9 of Schedule 2.

#### PART 8 – PARLIAMENT HOUSE GROUNDS

All that area of land comprising about 9 238 square metres, shown as Lot 1 and bounded by a heavy black line and shaded on Plan 7975 in the Central Plan Register, a reduced copy of which is set out, by way of illustration only, in Part 10 of Schedule 2.

#### PART 9 – PRINCES PARK

All that area of land comprising about 2.046 hectares, shown as Lot 1 and bounded by a heavy black line and shaded on Plan 7972 in the Central Plan Register, a reduced copy of which is set out, by way of illustration only, in Part 11 of Schedule 2.

#### PART 10 – SALAMANCA LAWNS

All that area of land comprising –

- (a) about 1 349 square metres, shown as Lot 1; and
- (b) about 2 192 square metres, shown as Lot 2 –

and bounded by heavy black lines and shaded on Plan 7973 in the Central Plan Register, a reduced copy of which is set out, by way of illustration only, in Part 12 of Schedule 2.

#### PART 11 – SOUNDY PARK

All that area of land comprising about 6 898 square metres, shown as Lot 1 and bounded by a heavy black line and shaded on Plan 9521 in the Central Plan Register, a reduced copy of which is set out, by way of illustration only, in Part 13 of Schedule 2.

#### **PART 12 – TASMAN MONUMENT**

All that area of land comprising about 868 square metres, shown as Lot 1 and bounded by a heavy black line and shaded on Plan 7974 in the Central Plan Register, a reduced copy of which is set out, by way of illustration only, in Part 14 of Schedule 2.

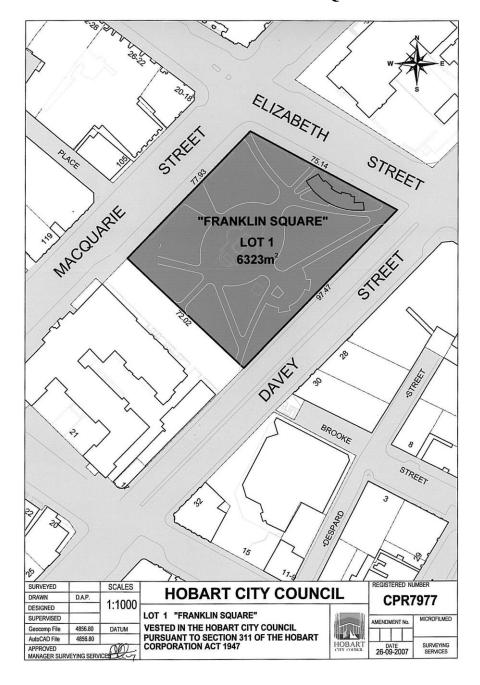
#### **PART 13 – UNIVERSITY ROSE GARDENS**

All that area of land comprising about 9 260 square metres, shown as Lot 1 and bounded by a heavy black line and shaded on Plan 9520 in the Central Plan Register, a reduced copy of which is set out, by way of illustration only, in Part 15 of Schedule 2.

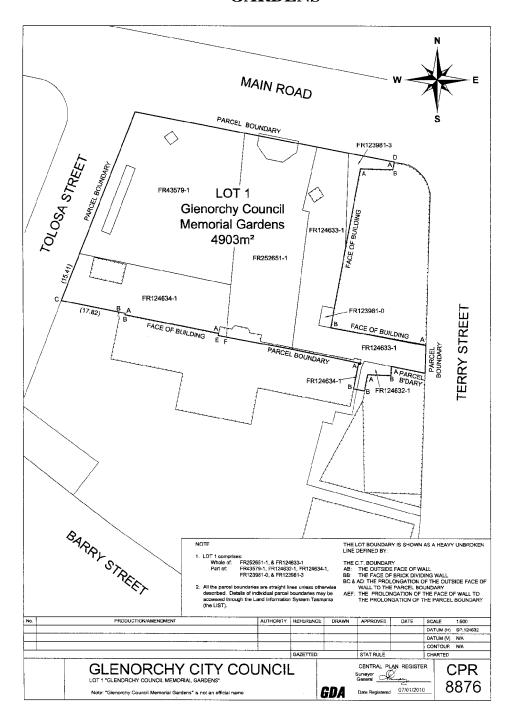
#### **SCHEDULE 2 – PLANS**

Schedule 1

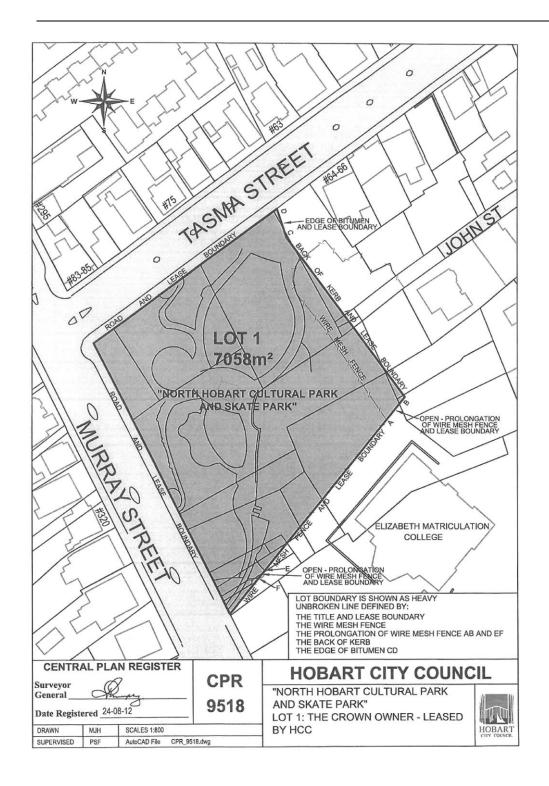
### PART 1 – FRANKLIN SQUARE



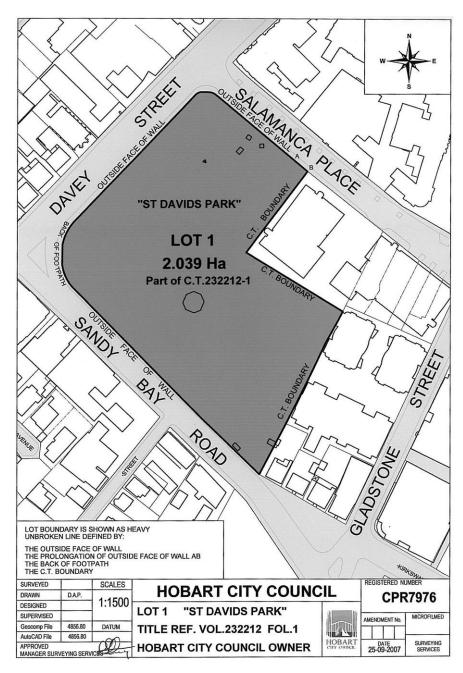
## PART 2 – GLENORCHY COUNCIL MEMORIAL GARDENS



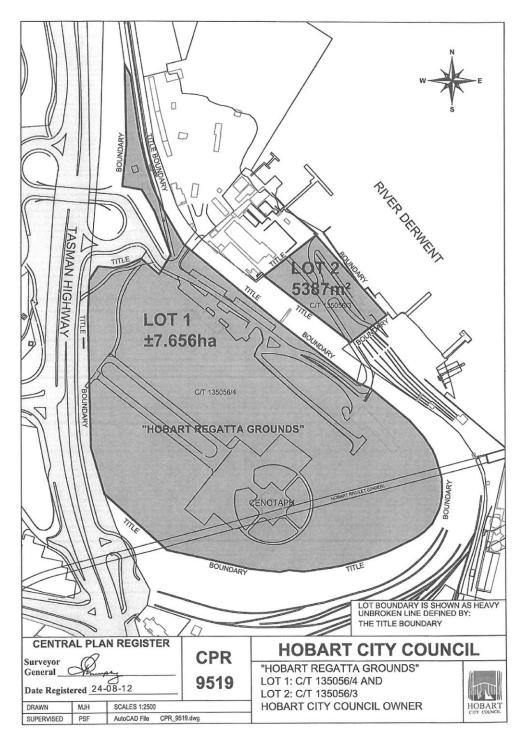
# PART 3 – NORTH HOBART CULTURAL PARK AND SKATE PARK



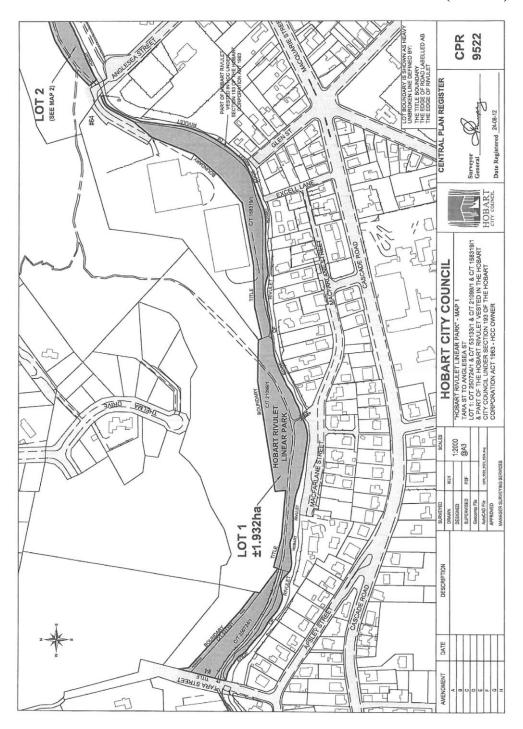
PART 4 – ST DAVIDS PARK



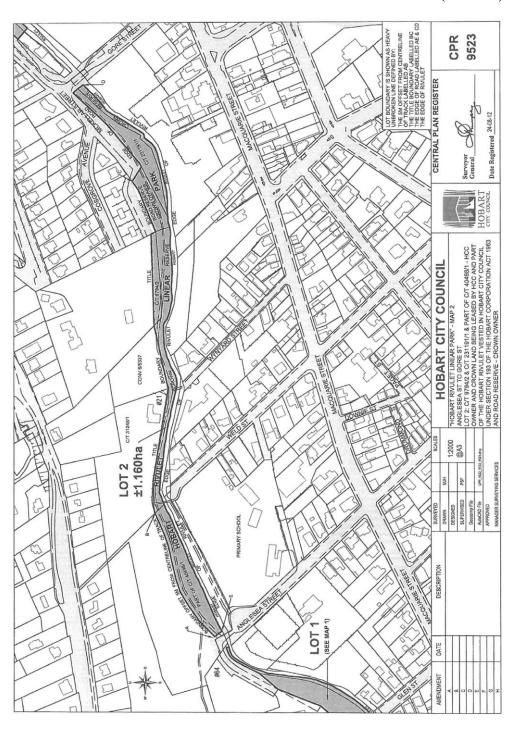
PART 5 – HOBART REGATTA GROUNDS



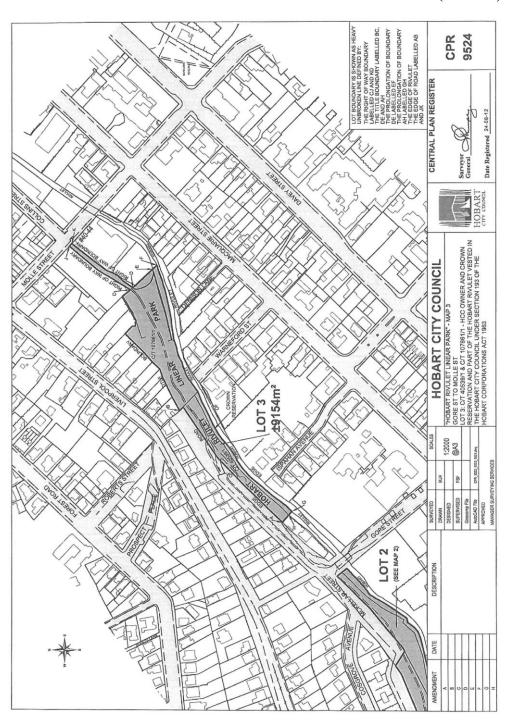
PART 6 – HOBART RIVULET LINEAR PARK (LOT 1)



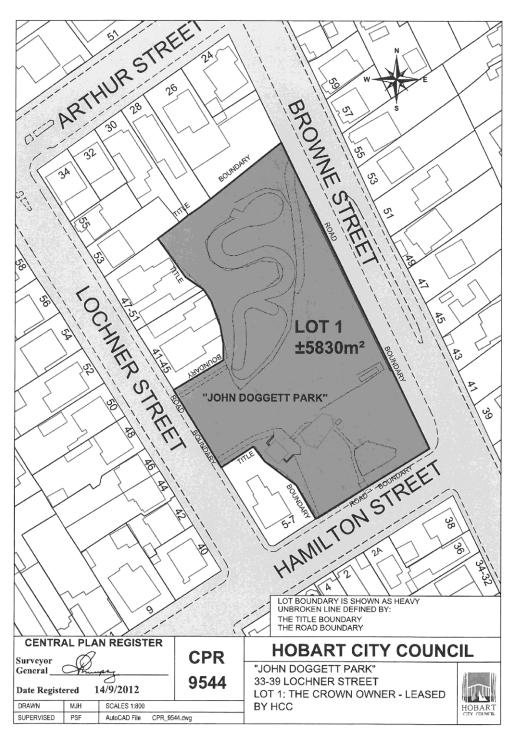
PART 7 – HOBART RIVULET LINEAR PARK (LOT 2)



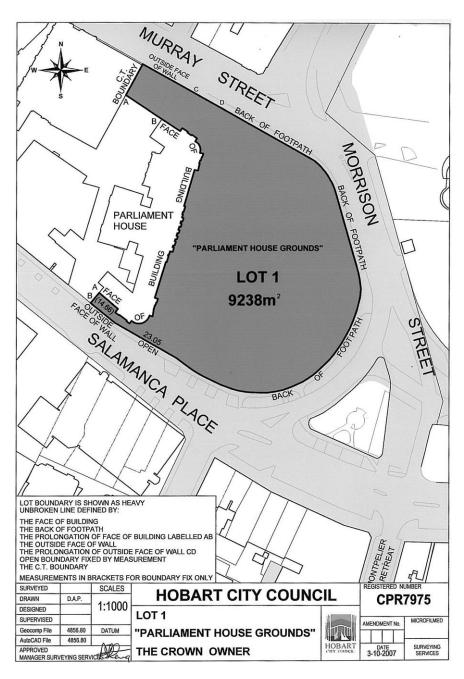
PART 8 – HOBART RIVULET LINEAR PARK (LOT 3)



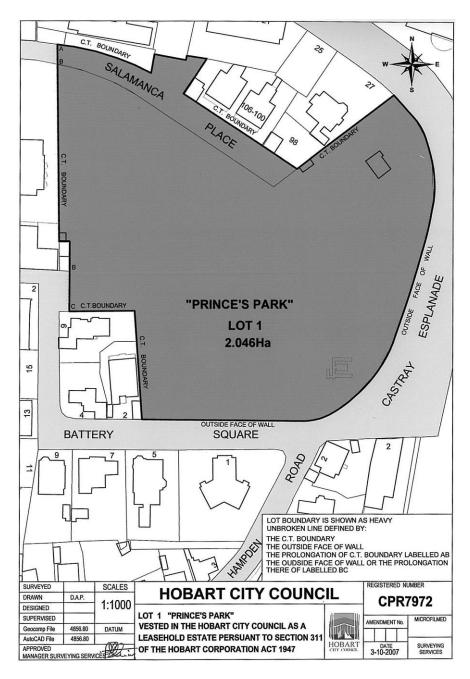
PART 9 – JOHN DOGGETT PARK



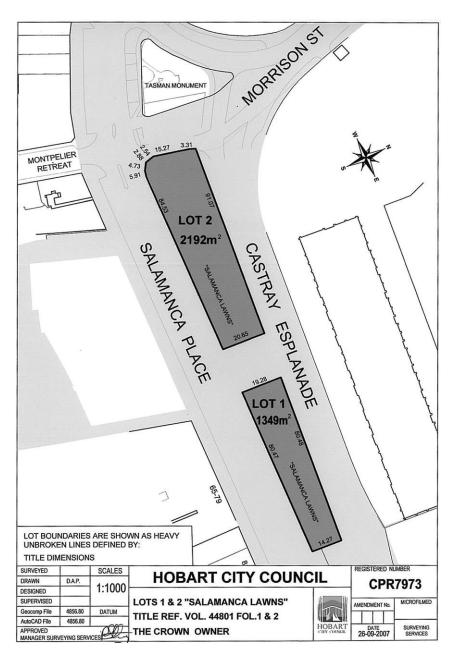
PART 10 – PARLIAMENT HOUSE GROUNDS



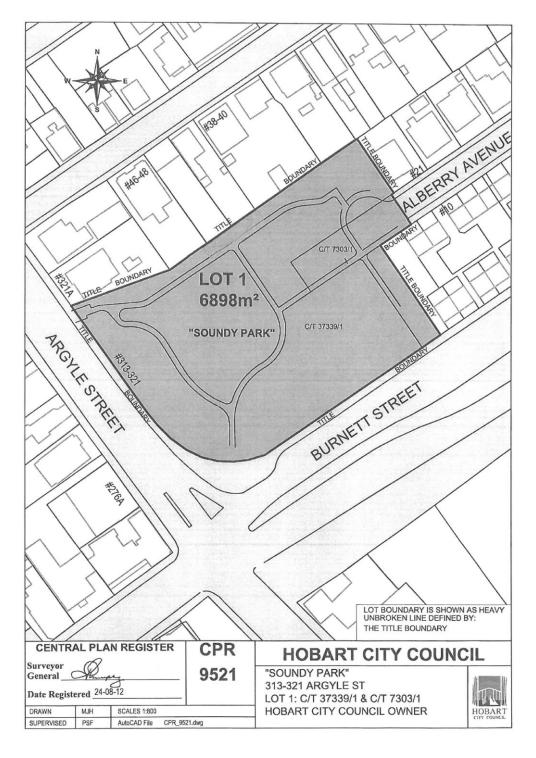
#### **PART 11 – PRINCES PARK**



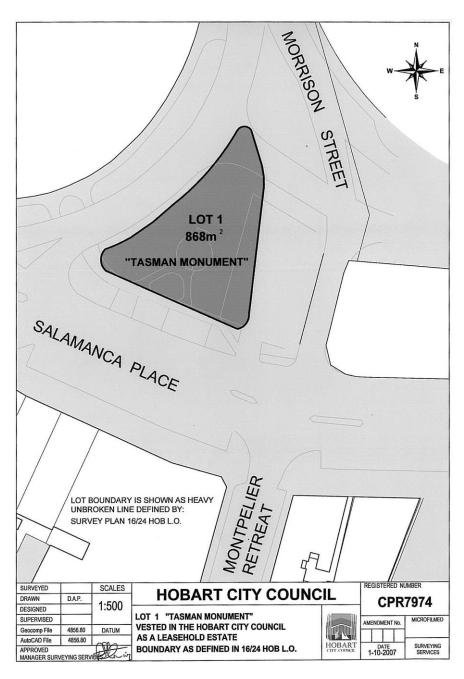
PART 12 – SALAMANCA LAWNS



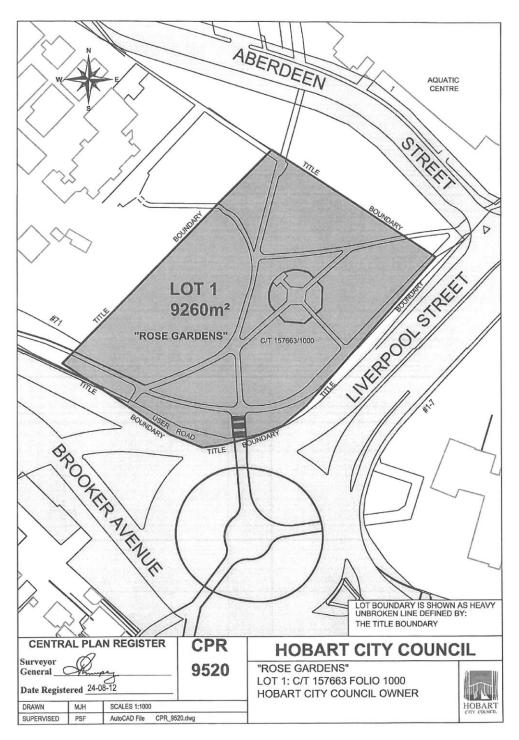
#### **PART 13 – SOUNDY PARK**



**PART 14 – TASMAN MONUMENT** 



**PART 15 – UNIVERSITY ROSE GARDENS** 



### **SCHEDULE 3 – INFRINGEMENT NOTICES**

Regulation 12

	Regulation	
	Section of Act	Penalty units
1.	Section 12(1)(a)	1
2.	Section 12(1)(b)	1
3.	Section 12(1)(c)	1
4.	Section 12(1)(d)	1
5.	Section 13(1)(a)	1
6.	Section 13(1)(b)	1
7.	Section 13(1)(c)	1
8.	Section 13(1)(d)	1
9.	Section 13(1)(e)	1
10.	Section 13(1)(f)	1
11.	Section 13(2)	1
12.	Section 13(4)	1
13.	Section 13(6)	1
14.	Section 13(7)	0.5
15.	Section 14B	1
16.	Section 15B(2)	1
17.	Section 15CA(1)	5
18.	Section 15CA(4)	5
	I	I

### Police Offences Regulations 2024 Statutory Rules 2024, No. 75

sch. 3

	Section of Act	Penalty units
19.	Section 16(1)	1
20.	Section 16(3)	1
21.	Section 19A(1)	1
22.	Section 25(2)	1
23.	Section 25(3)	1
24.	Section 26(1)	3
25.	Section 26(2)	3
26.	Section 37G(1)	10
27.	Section 37GA(3)	10
28.	Section 37JA(1)	5
29.	Section 41	1
30.	Section 48	1
31.	Section 49AB(1)	2
32.	Section 49AB(8)	2
33.	Section 49B(2)	2
	į į	

### Police Offences Regulations 2024 Statutory Rules 2024, No. 75

Printed and numbered in accordance with the *Rules Publication Act* 1953.

Notified in the *Gazette* on 27 November 2024.

These regulations are administered in the Department of Police, Fire and Emergency Management.

#### **EXPLANATORY NOTE**

(This note is not part of the regulations)

These regulations, for the purposes of the *Police Offences Act* 1935 –

- (a) prescribe public places where consumption of liquor is permanently or periodically prohibited; and
- (b) prescribe offences for which vehicles can be confiscated or clamped under the Act; and
- (c) prescribe certain miscellaneous matters including persons, fees, amounts and infringement notice offence penalties; and
- (d) are made consequentially on the repeal of the *Police Offences Regulations 2014* under section 11(2) of the *Subordinate Legislation Act 1992*.